


Madrid Nuevo Norte: The opportunity





LEGAL DISCLAIMER

©Crea Madrid Nuevo Norte S.A. (CreaMNN). All rights reserved.

Project Renders by Rogers Stirk Harbour + Partners and images by CreaMNN.

In accordance with articles 8 and 32.1 second paragraph of the Spanish Intellectual Copyright Act, it is expressly forbidden the reproduction, distribution and public communication, including making available modality, of all or part of the contents of this publication, for commercial purposes, in any format and by any technical means, without the authorization of CreaMNN. Data and materials contained herein may have Madrid Nuevo Norte Project (the Project) as a base. And reflect CreaMNN's own vision in some of its parts.

Data and materials in this document have been included following strict quality control procedures; its content constitutes an extract of the different sources mentioned and the Project. However, it may contain errors and it is not offered any express or implied warranty of its completeness or accurateness, nor its total or partial execution or it may take place in different terms set forth herein.

CreaMNN, its shareholders, governing body, management, employees or partners, do not assume any responsibility for its content, for any information, proposals, opinions or estimations included that may be subject to modification in any moment without the need to inform in any way but without any obligation to update, nor by the adoption of any decision based on the contents of this document.

LEED®, and its related logo, is a trademark owned by the U.S. Green Building Council® and is used with permission.

Sum ma ry

Madrid in figures 7

Population

Gross Domestic Product

Location and climate

Why invest in Madrid? 14

A city for living

A city for business

A city for tourism

A connected city

02

Madrid Nuevo Norte

The project

Context and magnitude

A strategic project

Innovation and Sustainability

Real Estate

Housing

Offices

Retail

.andmark

60

Madrid

01

Madrid in figures

Population

Spain's most populous city and the European Union's second most important capital in terms of demographic weight.

Population density



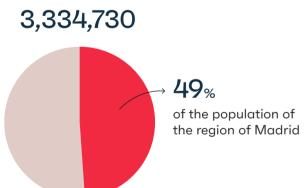
Spain's most populous city

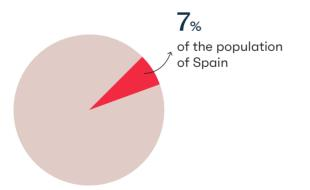
Population of the region of Madrid

6,779,888 inhabitants in 2020

Source: INE







Source: Madrid Facts and Figures 2020 Report (MF&F 2020). Madrid City Hall



Gross Domestic Product (GDP)

The engine driving Spain's largest regional economy.





€152.57 B

GDP of the city of Madrid in 2019

Gross Domestic Product Per Capita

Euros in 2020

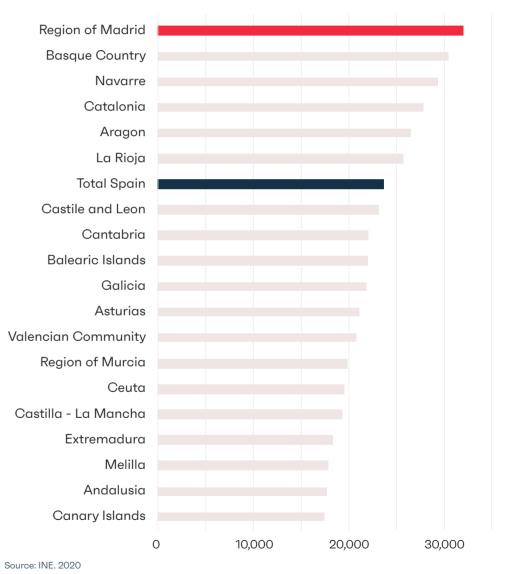
€46,715 Madrid

€35,876 Region of Madrid

€26,438 Spain

Comparison with other Spanish regions

GDP Per Capita in euros



Source: MF&F 2020

Source: MF&F 2020

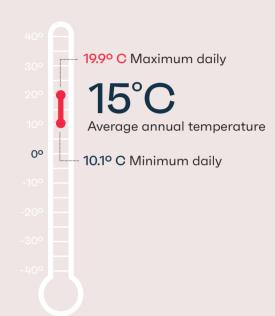
Location and climate

Located at the heart of the Iberian Peninsula, Madrid boasts a sunny climate.













Source: Turismo de Madrid, World Meteorological Organization (WMO), Copernicus Programme EU.

Source: MF&F 2020

Source: MF&F 2020

Why invest in Madrid?

A city for living

A welcoming capital city that offers great quality of life

Madrid is at the top of the ranking of the world's most liveable cities.

This is because of important factors such as the quality of its **public** services, safety, cultural and leisure options, as well as its flexible work models.





most liveable city in the world

(Mori Global Power City Index 2020)



most welcoming city in the world for expats (Internations Expat Cit Ranking 2019)



A complete educational system

The top-quality educational options in Madrid cover all educational cycles and models, from primary school to internationally renowned university and postgraduate studies.

Schools

585 state-run schools

570 privately-run schools

A global learning environment: renowned international schools and a wide range of bilingual educational options

Universities

- > UNED
- > Alcalá
- > Autónoma de Madrid
- > Carlos III
- > Complutense de Madrid
- > Politécnica de Madrid
- > Rey Juan Carlos

8

private

- > Alfonso X el Sabio
- > Antonio de Nebriia
- > Camilo José Cela
- > CEU San Pablo
- > Europea de Madrid
- > Francisco de Vitoria
- > Internacional Villanueva
- > Pontificia Comillas

of these are international students 305,000 Students enrolled in in-person universities

According to the most important international rankings, Madrid is home to some of the world's most prestigious business schools (Financial Times, Forbes, etc.)..

- > IE
- > IESE
- > ESADE

Source: MF&F 2020

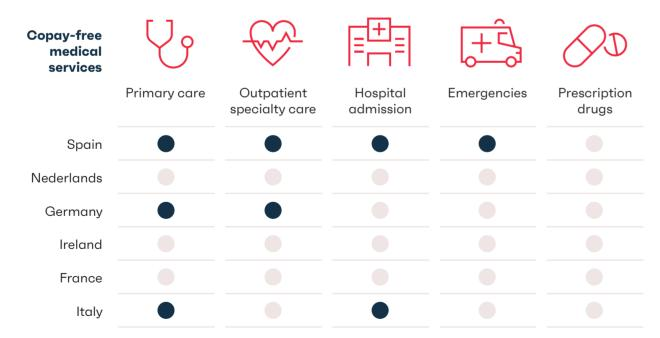
Source: Savills Aguirre Newman

Excellent universal healthcare system

The Spanish healthcare system gives citizens living in Madrid access to free primary and specialised care, hospital and emergency services, without any co-payment.

Foreigners who are not registered as residents in Spain can also receive healthcare based on the criteria of the National Health System.





Source: European Commision, Ministry of Health of Spain

A city for business

The place to create and develop your business

Madrid's dynamic lifestyle and its attractive legislative and tax framework for setting up all types of projects and initiatives create an environment that encourages investment and entrepreneurship.

No. 1

best southern European city to invest in
(Financial Times fDi European Cities & Regions of the Future 2020/2021)

2_{nd}

best European city for human capital and lifestyle

(Financial Times fDi European Cities & Regions of the Future 2020/202

 $\mathbf{3}_{\mathsf{rd}}$

most attractive city for businesses and employees

(Colliers Cities of Influence / QI 201



most attractive city in the world for foreign real estate investment
(C&W Winning in Growth Cities 2019/2020)

Madrid attracts the country's most important companies and is home to the Spanish headquarters of international corporations.

As the capital city, Madrid is also home to the most relevant public and private institutions.

Where everyone wants to be

540,544

active companies in the region of Madrid (2019)

16% of all companies in Spain

Source: MF&F 2020

International companies



Spanish institutions

In addition to large international companies, Madrid is home to Spain's main government institutions.

companies in the **lbex 35 Index** are based in Madrid

- > Acciona > Inmobiliaria Colonial
- > Acerinox
- > Grupo ACS
- > Aena Properties
- > Amadeus IT Group

> Bankinter

> PharmaMar

Mapfre

> Merlin

Naturgy

> Repsol

> Rovi

SolariaEnergía

> Red Eléctrica

- . 0 !!
 - > Cellnex Corporación Telecom
- Enagás
- > Endesa
- > Ferrovial
- > IAG
- > Indra Sistemas
- > Telefónica

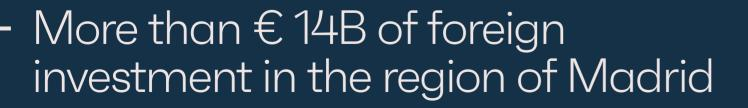
y Medio

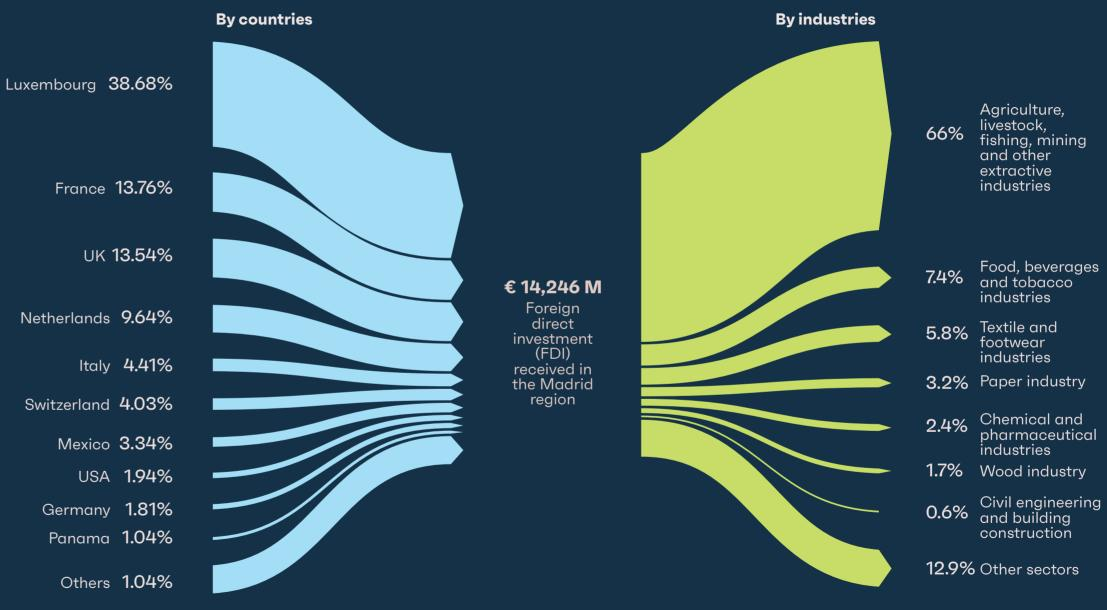
Ambiente

The world looks to Madrid

The region of Madrid is the leader in attracting foreign investment capital: the region receives almost two out of every three euros that come into the Spanish economy from abroad.







Source: MF&F 2020

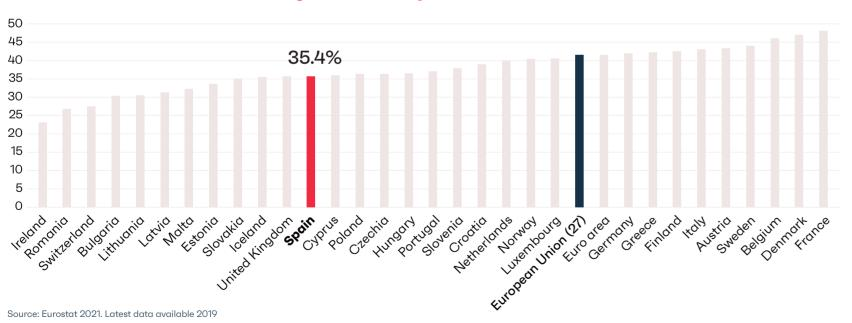
Favourable tax policy for investment and business activity

Spain: Moderate tax burden

Spain has a moderate ratio between tax revenues, including social security contributions, and GDP. The effective tax rate is based on tax reductions and incentives for investment, employment and R&D activities.

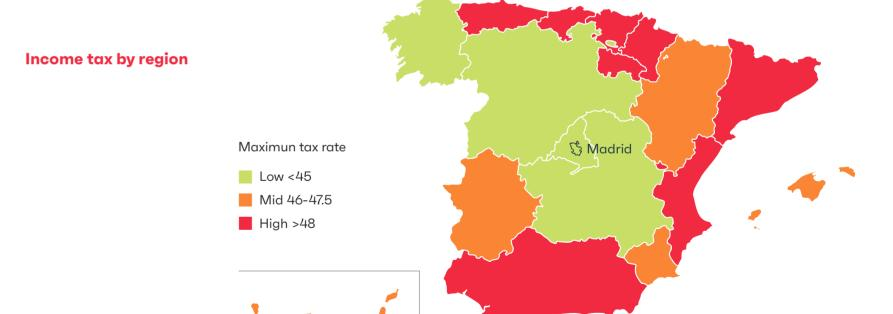


Countries UE. Tax Revenues (Including Social Security Contributors) as % of GDP



Madrid: the region with the lowest tax burden

Madrid's residents pay the lowest taxes in Spain. In the region of Madrid, wealth tax is discounted 100%. The rates for Property Transfer taxes and Document Duties are the lowest in the country, and Inheritance and Gift taxes are also very advantageous.



Source: Government of Madrid, 2019

A city for tourism

An attractive destination for visitors

Madrid is one of the world's biggest players in tourism because of its appeal as a destination, its infrastructure and its high quality tourism industry. Wide range of quality hotels

304 hotels in Madrid city



Source: Madrid City Council

Top 10 City Destinations Index 2021



Fun and entertainment augranteed

Madrid's leisure activities, culture, gastronomy, shopping and world-class sporting events are internationally recognised. A bustling city with its own personality.

A bustling, full of character city

Sports

Top 5 sports events by number of attendees (2019)

- > UEFA Champions League Final
- > Mutua Madrid Open
- > Rock 'n' Roll Madrid Marathon
- Copa Davis Final
- > Final stage of the Vuelta a España cycling race

€ 29,649,000

Public expenditure on sport in the region of Madrid

Shopping

Madrid is considered one of the top cities for shopping. Some of the most important international stores and boutiques can be found in its shopping centres and along its centrally-located streets such as Gran Vía or calle Serrano.



Source: MF&F 2020

Source: Euromonitor International

Food and dining

Madrid has some 3.100 restaurants, providing a diverse range of choices, and is recognised internationally for its high quality.



Source: Michelin Guide

Culture

Madrid, cultural capital

The combination of the Paseo del Prado. El Retiro Park and its surrounding urban area was declared a World Heritage site by the Unesco in 2021.



Some of the world's most prestigious museums

city of Madrid

Source: MF&F 2020

region of Madrid

Museums Top Three in 2019

Thousands of visitors





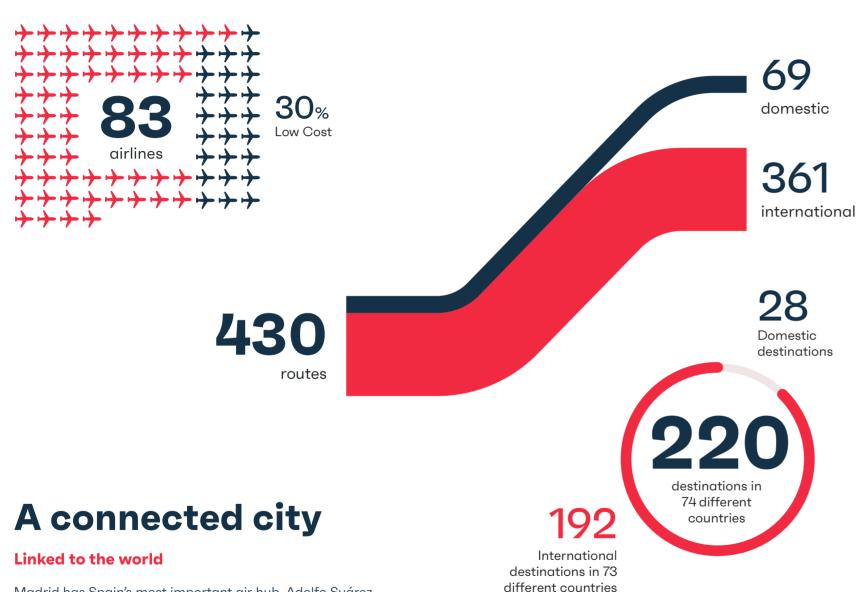


Prado Museum



Thyssen-Bornemisza Museum

Source: Instituto de Estadística de la Comunidad de Madrid. Statistical Yearbook



A leading hub and port to Latin America

The Adolfo Suárez Madrid-Barajas airport connects to the world's main cities and is located just 12 kilometres and 20 minutes from the centre of Madrid, making it extraordinarily accessible for a European airport.

	Distance to the city centre (km)	Time to the city centre (fastest transportation)					
Madrid	12 km	20 min					
Paris	28 km (CDG) / 18 km (ORY)	45 min (CDG)/ 30 min (ORY)					
Frankfurt	14 km	20 min					
Berlin	25 km	35 min					
Amsterdam	16 km	25 min					
Milan	50 km (MXP) / 8 km (LIN)	50 min (MXP)/20 min (LIN)					
Dublin	12 km	25 min					

Sources: Ernst & Young, Google Maps



Source: MF&F 2020

Madrid has Spain's most important air hub, Adolfo Suárez Madrid-Barajas airport. It is the gateway between Europe and Latin America and can host up to **70 million passengers per year.**

Source: MF&F 2020

Connected to Spain by High Speed Rail

Madrid is the main hub of Spain's high-speed rail network. At 3,000 kilometres, this network is second longest in the world, beaten only by China's.



Spain's High-Speed Rail system will be unified, expanded and liberalised, with Madrid as its centre

Madrid Nuevo Norte

The project

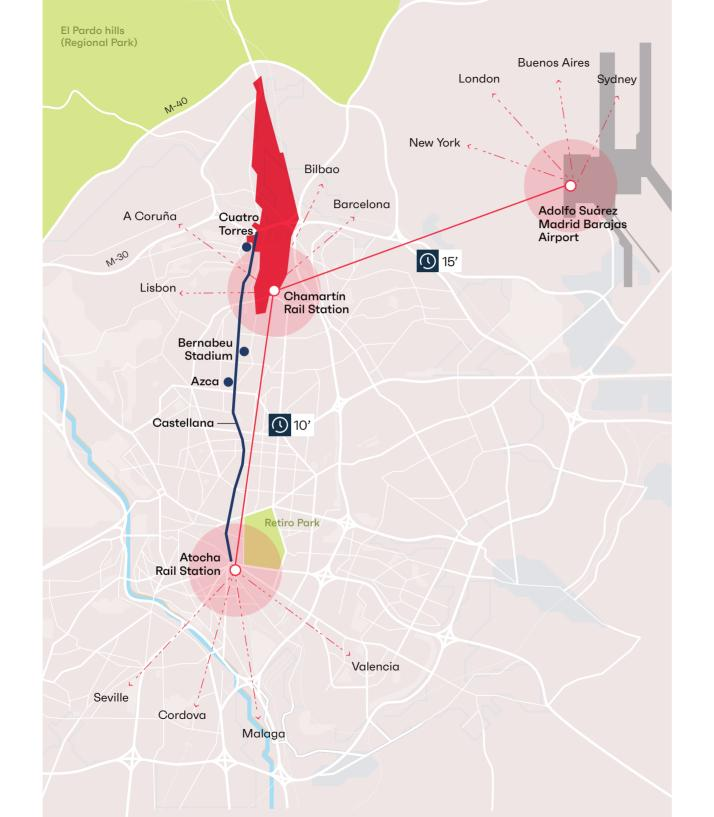
Context and magnitude

Strategic location

Madrid Nuevo Norte is strategically located in the northern area of the capital, **in the heart of Madrid's urban and business hub**.

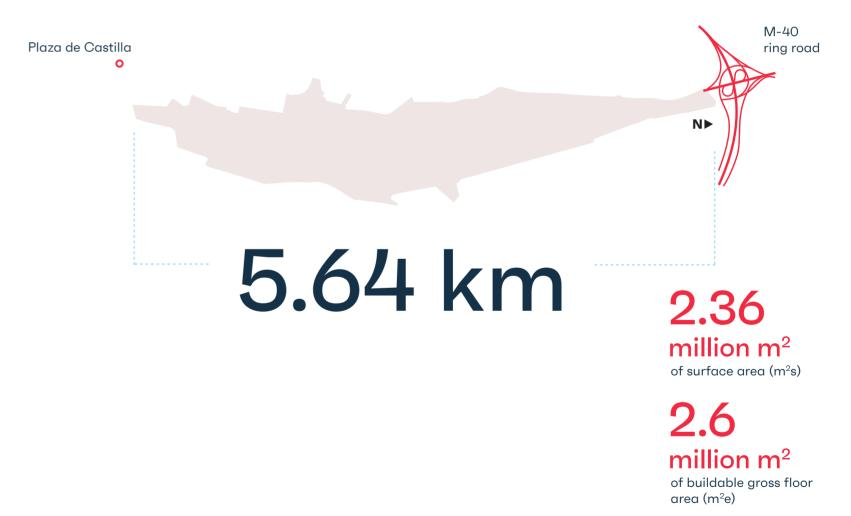
The Madrid-Chamartín-Clara Campoamor Station is located inside the project area, with its immense potential to connect to the rest of Madrid and Spain.

The project is also located just minutes from Adolfo Suárez Madrid-Barajas International Airport. Madrid Nuevo Norte will have maximum accessibility to the rest of the city and the region thanks to a hyper-connected public transport network and direct access to the M-30 and M-40 ring roads and the A-1 motorway.



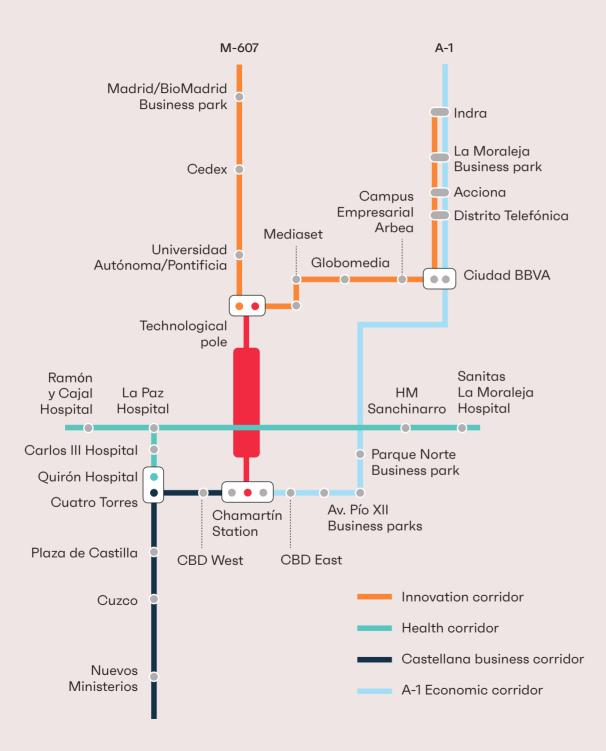
Scope

Madrid Nuevo Norte will be developed over an area of approximately **2.36 million square metres**. The project's north-south distance is the same as the distance between Plaza de Castilla and the Neptuno fountain, in the historical city centre.



Axes of activity

The city's main economic hubs converge in Madrid Nuevo Norte, along with other areas of activity such as healthcare, education and technology.



What's happening in the north of Madrid?

A variety of important projects of different sizes are currently underway in the northern part of the capital.

1 LA PAZ HOSPITAL

Comprehensive renovation and expansion to 25 floors and 325,000 m². The hospital will grow by 75% thanks to a regional investment of EUR 500 M.

2 METROPOLITAN FOREST

A 75-km wooded ring with 100,000 indigenous trees surrounding Madrid. It connects to Madrid Nuevo Norte's network of parks.

3 NORTH JUNCTION

Remodelling this strategic traffic junction will reduce CO2 emissions by more than 70%.

4 AZCA

The old CBD is being renovated as part of a private initiative to apply sustainability criteria and create a new contemporary image.

5 SANTIAGO BERNABÉU STADIUM

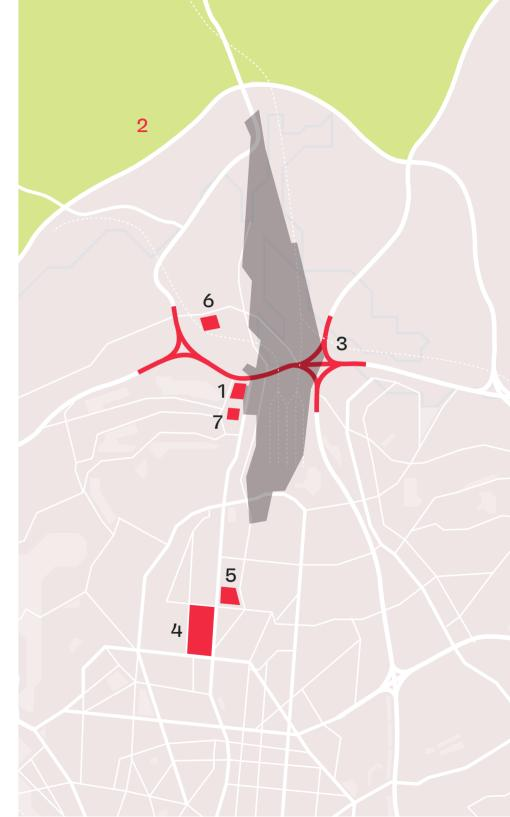
With a budget of EUR 575 M, the stadium will be a new icon of the city. It will have spaces for leisure, restaurants, a museum and will renovate 66,000 m² of urban environment.

6 CLESA

A mixed-use tertiary complex with offices, hotel, commercial and residential use for students.

7 IE TOWER

A mixed-use tower in the Cuatro Torres business complex, with a business school (IE), a private clinic (Quirón) and 16,000 m² of commercial and leisure areas.



A strategic project

A dense, compact environment for a variety of uses

Madrid Nuevo Norte's urban planning is dense, compact and is designed for a mixture of uses, seeking to promote **urban life**, economic activity and the welfare of citizens at all scales.





Total figures in thousands of m²

Green spaces

Public facilities

Residential

Commercial

Other public services

APE 05.31 APE 08.20 **Chamartín CBD** Malmea-San Roque-Tres Olivos m^2 793,878 Area 1.029.647 Area **Gross Floor Area** 1,300,000 965.321 **Gross Floor Area** 207,180 Free-Market Housing Free-Market Housina 564.859 Affordable Housing 52.820 Affordable Housing 149,479 Offices 987,000 Offices 214.864 53,000 Retail Retail 36.119 APR 05.10 **Chamartín Station** m^2 APE 08.21 236,324 Area

180,000

180,000

Sectors and buildable Gross Floor Areas

Gross Floor Area

Offices

For management purposes, the project is divided into **four** domains. These are governed under the same guidelines of sustainability, innovation and urban regeneration while also respecting the specific physical characteristics and identities of each one at all times.

m^2 304,976 Area **Gross Floor Area** 211,992 58.578 Free-Market Housing Affordable Housing 15,619

Las Tablas Oeste

123,795 Offices 14,000 Retail

NÞ

Key economic impact for Spain

Madrid Nuevo Norte and the public infrastructure associated with the renovation of the north of the capital will also have an economic impact on the region and on the country as a whole. This effect was analysed in a study by the L. R. Klein Institute for Economic Forecasting, attached to the Universidad Autónoma de Madrid (UAM).

Over the course of the project's 24-year life span, Madrid Nuevo Norte will have a significant impact on the regional and national economies. In Spain it will generate a total of:

Impact on national GDP

15.2 B€

Total capital flows

25.2 B€

Investment needed to transform the north of Madrid

11.1 B€

1.8 B€ in public investment

9.3 B€

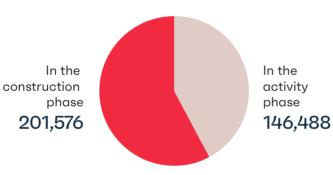
in private investment

Additional private investment to buy real estate

14.1 B€

Jobs linked to the project

348,064



Innovation and sustainability

A model of innovation for the EU

The European Commission has selected Madrid Nuevo Norte as a pilot project and a reference in innovation in several projects to increase the efficiency of urban environments and buildings.

Participation in European institutions that support Madrid Nuevo Norte's uniqueness and innovation:

> Energy: District heating and cooling networks:

THERMOS (H2020)*.

European Comission Project promoted by the European Commission, which has chosen Madrid Nuevo Norte as a case study.

PROBONO (H2020).

European Comission Positive-energy district geothermal network project for the Las Tablas Oeste domain.

> Low-emissions construction:

EU CINCO.

Laudes Foundation & EIT Climate KIC (European Comission) Project that analyses how to decarbonise construction. with Madrid Nuevo Norte as a case study.

> Mobility:

RAISE-UB.

EIT Urban Mobility KIC (European Comission) Shared mobility vehicles in the areas around railway stations.

> Standards. Promote decarbonisation:

MADRID DEEP DEMO.

EIT Climate KIC (European Comission) - Ayuntamiento de Madrid Test bench for Madrid's

transition to a regulatory model that mitigates the climate emergency.



Case study and example in EU research

^{*}This project has received funding from the European's Union Horizon 2020 research and innovation programme under grant agreement No 101037075

Madrid Nuevo Norte, an international benchmark

Madrid Nuevo Norte aims to serve as a model of sustainability and innovation for urban developments around the world.

In addition, it is the first project be simultaneously pre-certified according to the most prestigious international standards, BREEAM ES URBANISMO 2020 and LEED v4.1 Cities and Communities Plan and Design, to achieve the highest social, economic and environmental standards.

Ground-breaking urban design, pre-certified by the most prestigious sustainability seals







In line with the 2030 Agenda

Madrid Nuevo Norte, in addition to using innovative measures to create an excellent urban environment, also showcases the best practices and the most advanced policies in the field of urban planning to achieve the Sustainable Development Goals.



The SDGs in Madrid Nuevo Norte

	1 POVERTY	2 ZEBO HUMGER	3 GOOD HEALTH AND WELL-DIGNS	4 quality Education	5 GENGER EQUALITY	G CLEAN WATER AND SANITATION	7 AFFORDABLE AND CLEAR ENERGY	8 DECENT WORK AND ECONOMIC GROWTH	9 INDESTRY, INNOVATION AND INFRASTRUCTURE	10 REDUCED NEQUALITIES	11 SUSTAINABLE CITIES AND CONMUNITIES	12 RESPONSIBLE CONSUMPTION AND PRODUCTION	13 CLEMATE ACTION	14 the selon water	15 dire	16 PEAGE, JUSTICE AND STRONG PAST PUTPONS	17 PARTIMEESINES FOR THE GOALS
Urban Design	•	•	•	•	•	•	•	•	•	•	•	•	•	•		•	•
Energy H		•				•			•	•	•	•	•			•	•
Drainage 🕠						•								•	•		•
Circular Economy												•	•				•
Accessibility 0	•		•		•			•		•	•						•
Digitalisation 🙃						•	•		•	•	•						•
Logistics		•	•						•		•						•
Mobility			•				•	•	•	•	•		•		•		•

An ambitious, comprehensive sustainability strategy

A comprehensive strategy has been developed that defines guidelines for urban development projects, with sustainability and liveability as the key aspects in new developments.

This strategy is defined in eight white papers and contains technical analyses, best practices, as well as the requirements, guidelines and implementation strategies.

It also proposes lines of research, pilot tests, roadmaps and the requirements to apply the measures.

Providing solutions to major urban challenges



Urban Design

Green infrastructure



Energy: Decarbonisation

Carbon Neutral



Drainage: Water use

Minimising the water footprint



Circular Economy

Minimise the materials footprint



Accessibility

Urban planning for everyone



Digitalisation

Moving towards smart cities



Last Mile Logistics

Sustainable and innovative



Sustainable Mobility

Design centred around public transport

Construction phase

Demolition waste management:

- > Reduction of +9,000 tonnes of CO2
- > Reduction of carbon footprint ±70 %
- > Reuse of 92% of waste on site + additional 6% in specialised plants

Building construction:

- > Study of life cycle and polluting materials in construction projects
- > Decarbonisation through the design
- > Substitution of gardens for paved surfaces: reduces carbon footprint in construction



Mobility

Change in the mobility paradigm:

- > 80% of trips by sustainable means
- > 13 km cycling network connected to existing infrastructure
- > Walkable city

Intermodality:

> Hubs and nodes

Public transportation structures urban design:

 Increased buildable GFA and mix of uses around transportation hubs

Hyperconnected public transport network:

Deterrent measures:

- > Fewer parking spaces
- > Public transport given priority

Decarbonise private transport

- > Deploy electric vehicle infrastructure
- > Shared mobility

Resources & Nature-Based Solutions

Sustainable Urban Drainage Systems:

- > Respecting the water cycle
- > 70% reduction of water discharged to sewer systems
- > Reduction of energy demand management of drainage networks

Reclaimed water:

> Reduction of drinking water demand: ±48%


District heating and cooling networks

> Energy savings in offices and homes

Non-renewable consumption: 50% less than the maximum allowed by law

Green infrastructure as a CO2 sink:

- > Green corridor
- > Connection with regional ecosystems
- > Naturalisation of surfaces: green roofs & façades, ecobridges







A ground-breaking process for citizen engagement

For the first time in its geographical environment, a project of these characteristics is committed to **informing, consulting and involving citizens** at all stages, with the conviction that the only way to build a city is by placing people at the centre and ensuring social support that guarantees the development's success.

This support is shown by the extent of citizen participation over time and **the historical consensus on the project** by all the public institutions involved in its development, with all of the political groups represented in the Madrid City Council voting in favour of it.

The project involves citizens and groups from the adjacent neighbourhoods, as well as from the entire city of Madrid, taking into account **the diversity of age, gender and abilities**, in order to take their needs into account and incorporate them into the project.

45,306
direct participants

The quality of citizen participation in Madrid Nuevo Norte is evaluated continuously based on the assessment criteria of two international organizations:

- > International Association for Public Participation (IAP2)
- National Standards for Community Engagement -Scottish Government

The process also meets BREEAM pre-certification standards


Topics addressed in the participatory process



Source: Madrid Nuevo Norte Citizen Participation Process Assessment Report.

Almudena Cano PhD, London Doctoral Design Centre

Madrid Nuevo Norte is centred around people



Real Estate

Housing



Housing market opportunities

Market context and trends

- > Singles and couples are projected to be the largest growing groups among households in 2035.
- > Homeownership perception has been changing and younger generations do not prioritize purchase over renting.

Second-to-none location for living in Madrid

The proposal of Madrid Nuevo Norte

Full urban accessibility (15 min city)



Offices



Office market opportunities

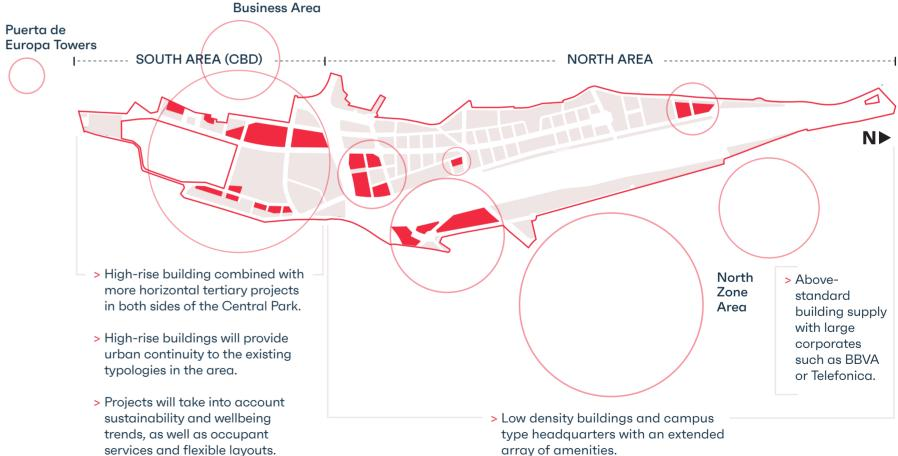
Market context and trends

> Current Madrid's CBD area has an outdated stock. Scarcity of new developments. More than half of the stock in the CBD is below Grade A.

The proposal of **Madrid Nuevo Norte**

Cuatro Torres

A magnet site that will impulse a thriving project



Retail



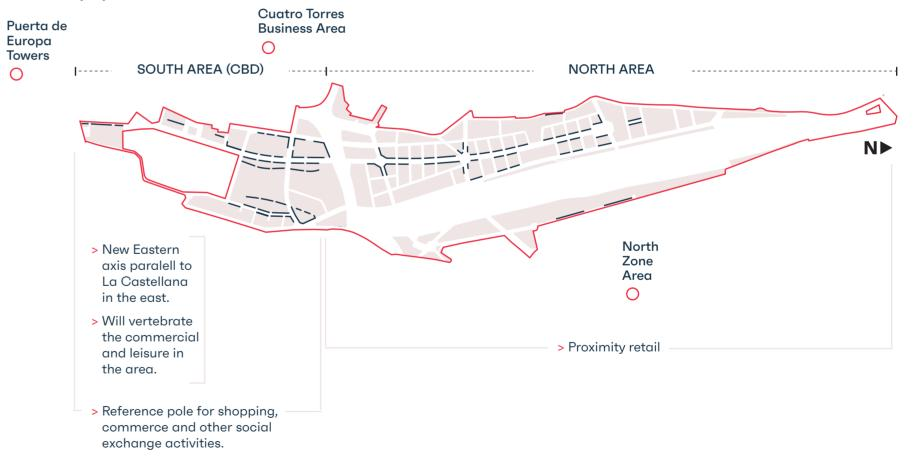
Retail market opportunities

Market context and trends

International trends are moving increasingly towards streetlevel retail and shopping in urban environments that make pedestrians a priority.

Locating your business in the new icon of Madrid

The proposal of Madrid Nuevo Norte



Landmark facilities

Public facilities in Madrid Nuevo Norte

The generous volume of space dedicated to social infrastructure will leverage residents for educational services, health facilities or spaces for cultural venues.

But far beyond a response for local needs, the project foresees the use os reserved public land as a reference site to complement existing educational, health clusters or a cultural magnet that will position the uniqueness of the place. Madrid Nuevo Norte has identified 4 singular land plots to generate a magnet site to boost the project. Proposals currently under analysis are oriented to life sciences sector, the expansion of Madrid existing cultural proposal, higher education and start-up incubators.





CREA MADRID NUEVO NORTE

Follow us on:











www.creamadridnuevonorte.com