


## Madrid Nuevo Norte: The opportunity





#### LEGAL DISCLAIMER

©Crea Madrid Nuevo Norte S.A. (CreaMNN). All rights reserved.

Project Renders by Rogers Stirk Harbour + Partners and images by CreaMNN.

In accordance with articles 8 and 32.1 second paragraph of the Spanish Intellectual Copyright Act, it is expressly forbidden the reproduction, distribution and public communication, including making available modality, of all or part of the contents of this publication, for commercial purposes, in any format and by any technical means, without the authorization of CreaMNN. Data and materials contained herein may have Madrid Nuevo Norte Project (the Project) as a base. And reflect CreaMNN's own vision in some of its parts.

Data and materials in this document have been included following strict quality control procedures; its content constitutes an extract of the different sources mentioned and the Project. However, it may contain errors and it is not offered any express or implied warranty of its completeness or accurateness, nor its total or partial execution or it may take place in different terms set forth herein.

CreaMNN, its shareholders, governing body, management, employees or partners, do not assume any responsibility for its content, for any information, proposals, opinions or estimations included that may be subject to modification in any moment without the need to inform in any way but without any obligation to update, nor by the adoption of any decision based on the contents of this document.

LEED®, and its related logo, is a trademark owned by the U.S. Green Building Council® and is used with permission.

# Sum ma ry

O1 Madrid

02

#### **Madrid Nuevo Norte**

Madri	d in 1	figures	

**Population** 

**Gross Domestic Product** 

Location and climate

#### Why invest in Madrid? 14

A city for living

A city for business

A city for tourism

A connected city

#### The project

35

**Context and magnitude** 

A strategic project

**Innovation and Sustainability** 

#### **Real Estate**

**53** 

Housing

Offices

Retail

#### Landmark

facilities

**6**U

# Madrid

01

## **Madrid in figures**

### **Population**

Spain's most populous city and the European Union's second most important capital in terms of demographic weight.

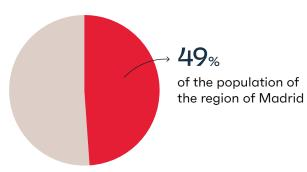
#### **Population density**

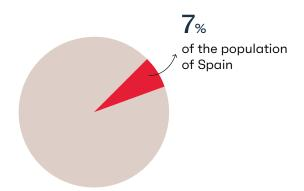


# Spain's most populous city



3,286,662





Source: Madrid Facts and Figures Report (MF&F 2021). Madrid City Hall

#### Population of the region of Madrid

# 6,726,884 residents in in 2021

Source: INE



### Gross Domestic Product (GDP)

The engine driving Spain's largest regional economy.



€168.91B

**GDP** of the city Madrid in 2022

#### **Gross Domestic Product Per Capita**

Purchasing power parity in 2021 (p.p.p.)

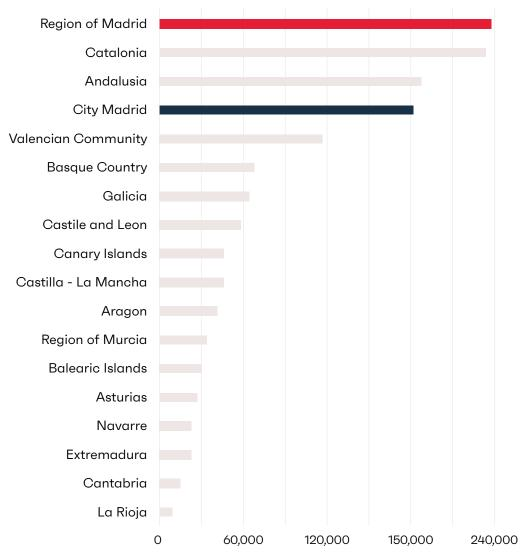
150 City of Madrid

> 100 EU Average

83 Spain

#### **Comparison with Spanish regions**

GDP in billions of euros, 2021



Source: Socioeconomic Analysis 2023. Madrid City Hall

Source: INE. Source: Socioeconomic Analysis 2023. Madrid City Hall

### **Location and climate**

Located at the heart of the Iberian Peninsula, Madrid boasts a sunny climate.





Source: MF&F 2020

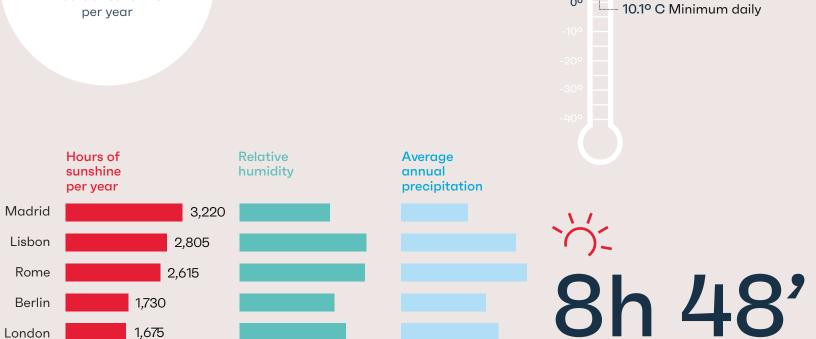


1,675

1,660

London

Paris



Source: Turismo de Madrid, World Meteorological Organization (WMO), Copernicus Programme EU.

Source: MF&F 2020

19.9° C Maximum daily

00

Hours of sunshine per

day (daily average)

Average annual temperature

# Why invest in Madrid?

### A city for living

#### A welcoming capital city that offers great quality of life

Madrid is at the top of the ranking of the world's most liveable cities.

This is because of important factors such as the quality of its **public** services, safety, cultural and leisure options, as well as its flexible work models.



in Europe in life expectancy (Eurostat 2022)



most sustainable city in the world (Sustainable Travel Index - Euromonitor, 2023)



#### A complete educational system

The top-quality educational options in Madrid cover **all educational cycles and models**, from primary school to internationally renowned university and postgraduate studies.

## Schools

585 state-rur schools

privately-run schools

partially state-funded schools

A global learning environment: renowned international schools and a wide range of bilingual educational options

Source: MF&F 2020


Universities

public

- > UNED
- > Alcalá
- > Autónoma de Madrid
- > Carlos III
- > Complutense de Madrid
- > Politécnica de Madrid
- > Rey Juan Carlos

private

- > Alfonso X el Sabio
- > Antonio de Nebrija
- > Camilo José Cela
- > CEU San Pablo
- > Europea de Madrid
- > Francisco de Vitoria
- > Internacional Villanueva
- > Pontificia Comillas



According to the most important international rankings, Madrid is home to some of the world's **most** prestigious business schools (Financial Times, Forbes, etc.)..

- > IF
- > IESE
- > ESADE


Source: Savills Aguirre Newman

### Excellent universal healthcare system

The Spanish healthcare system gives citizens living in Madrid access to free primary and specialised care, hospital and emergency services, without any co-payment.

Foreigners who are not registered as residents in Spain can also receive healthcare based on the criteria of the National Health System.





Source: European Commision, Ministry of Health of Spain

### A city for business

#### The place to create and develop your business

Madrid's **dynamic lifestyle** and its **attractive legislative and tax framework** for setting up all types of projects and initiatives create an environment that encourages investment and entrepreneurship.

3rd

city in Europe in terms of human capital and lifestyle

(Financial Times fDi European Cities & Regions of the Future 2021/2022)

5<sup>th</sup>

best city in southern Europe for investment

Financial Times fDi European Cities & Regions of the Future 2021/2022,

6<sup>th</sup>

worldwide in the number of international conferences

(ICCA Business Analytics 2022)

6<sup>th</sup>

among emerging startup ecosystems in Europe

(The Global Startup Ecosystem Report 2023)

Madrid attracts the country's most important companies and is home to the Spanish headquarters of international corporations.

As the capital city, Madrid is also home to the most relevant public and private institutions.

# Where everyone wants to be

558,607

active companies in the region of Madrid (2022)



Source: INE

#### **International companies**

**Spanish institutions** 

In addition to large international companies, Madrid is home to Spain's

main government institutions.

#### companies in the **lbex 35 Index** are based in Madrid > Inmobiliaria > Acciona Colonial > Acerinox > Logista > Grupo ACS > Mapfre > Aena > Merlin > Amadeus IT **Properties** Group > Naturgy > Bankinter > Red Eléctrica > Cellnex Corporación Telecom > Repsol > Enagás > Rovi > Endesa > Solaria > Ferrovial Energía y Medio Ambiente > IAG

> Telefónica

> Indra

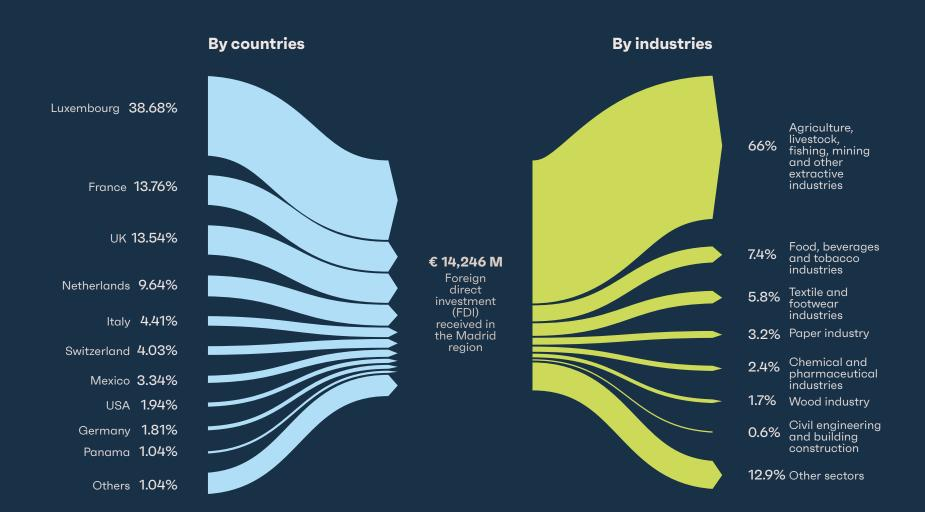
Sistemas

#### The world looks to Madrid

The region of Madrid is the **leader in attracting foreign investment** capital: the region receives almost two out of every three euros that come into the Spanish economy from abroad.



More than € 14B of foreign investment in the region of Madrid



Source: MF&F 2020

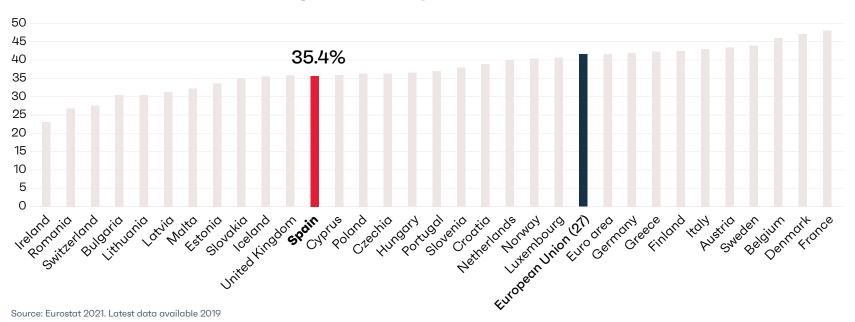
#### Favourable tax policy for investment and business activity

#### Spain: Moderate tax burden

Spain has a moderate ratio between tax revenues, including social security contributions, and GDP. The effective tax rate is based on tax reductions and incentives for investment, employment and R&D activities.



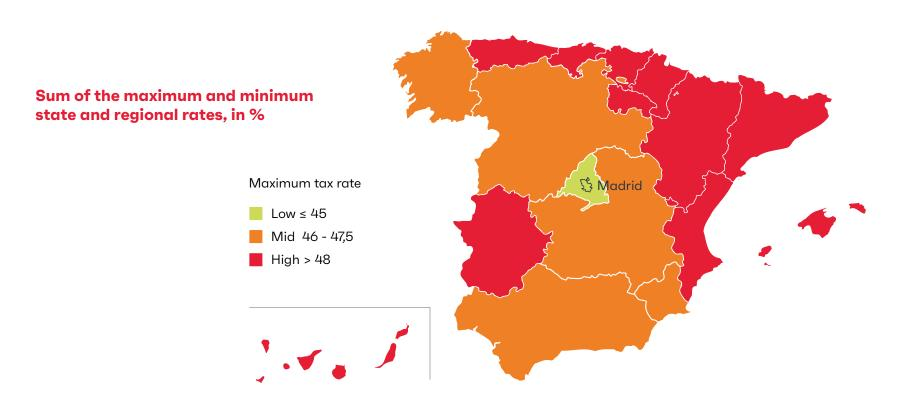
#### Countries UE. Tax Revenues (Including Social Security Contributors) as % of GDP



24

#### Madrid: the region with the lowest tax burden

Madrid's residents pay the lowest taxes in Spain. The rates for Property Transfer taxes and Document Duties are the lowest in the country, and Inheritance and Gift taxes are also very advantageous.



Source: Compilation based on the regional regulations of the Autonomous Communities, 2024

### A city for tourism

#### An attractive destination for visitors

Madrid is one of the world's biggest players in tourism because of its appeal as a destination, its infrastructure and its high quality tourism industry. Wide range of

304
hotels in Madrid city



Source: Madrid City Council

#### **Top 10 City Destinations Index 2022**



### Fun and entertainment guaranteed

Madrid's leisure activities, culture, gastronomy, shopping and world-class sporting events are internationally recognised. A bustling city with its own personality.

# A bustling, full of character city

#### **Sports**

Top 5 sports events by number of attendees (2019)

- > UEFA Champions League Final
- > Mutua Madrid Open
- > Rock 'n' Roll Madrid Marathon
- > Copa Davis Final
- > Final stage of the Vuelta a España cycling race

€ 29,649,000

**Public expenditure** on sport in the region of Madrid

#### **Shopping**

Madrid is considered one of the top cities for shopping. Some of the most important international stores and boutiques can be found in its shopping centres and along its centrally-located streets such as Gran Vía or calle Serrano.



Source: MF&F 2020

#### **Food and dining**

Madrid has some 3,100 restaurants, providing a diverse range of choices, and is recognised internationally for its high quality.



More than 3,000 restaurants

Source: Michelin Guide

#### **Culture**

#### Madrid, cultural capital

The area consisting of the Paseo del Prado, Retiro Park, and the surrounding neighbourhood was declared a UNESCO World Heritage Site in 2021.



# Some of the world's most prestigious museums

129

museums in the region of Madrid

95
museums in the city of Madrid

Source: MF&F 2020

#### **Museums Top Three in 2019**

Thousands of visitors



Reina Sofía Museum (MNCARS)

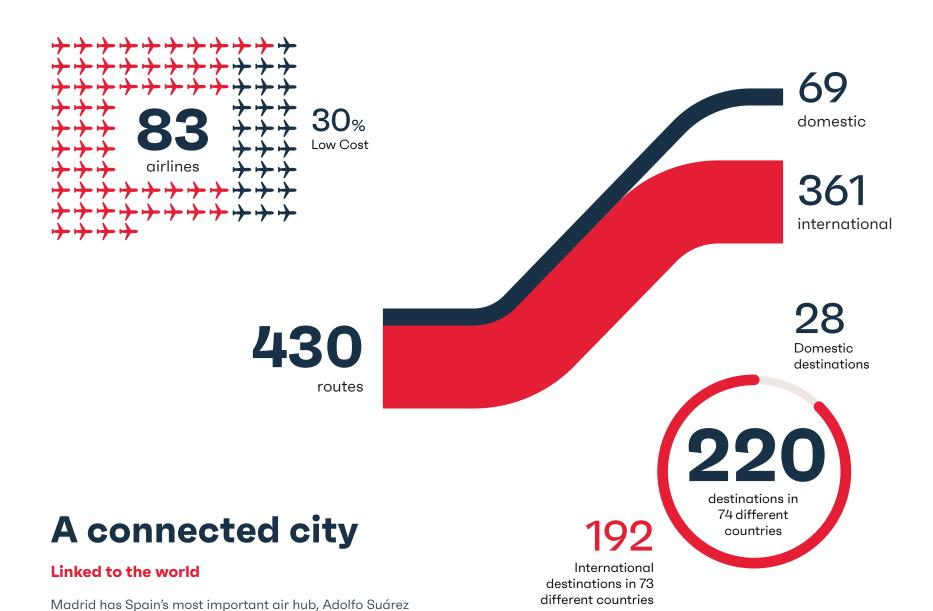


Prado Museum



Thyssen-Bornemisza Museum

Source: Instituto de Estadística de la Comunidad de Madrid. Statistical Yearbook



Source: MF&F 2020

Madrid-Barajas airport. It is the gateway between Europe and Latin America and can host up to **70 million passengers per year.** 

## A leading hub and port to Latin America

The Adolfo Suárez Madrid-Barajas airport connects to the world's main cities and is located just 12 kilometres and 20 minutes from the centre of Madrid, making it extraordinarily accessible for a European airport.

	Distance to the city centre (km)	Time to the city centre (fastest transportation)
Madrid	12 km	20 min
Paris	28 km (CDG) / 18 km (ORY)	45 min (CDG)/ 30 min (ORY)
Frankfurt	14 km	20 min
Berlin	25 km	35 min
Amsterdam	16 km	25 min
Milan	50 km (MXP) / 8 km (LIN)	50 min (MXP)/20 min (LIN)
Dublin	12 km	25 min

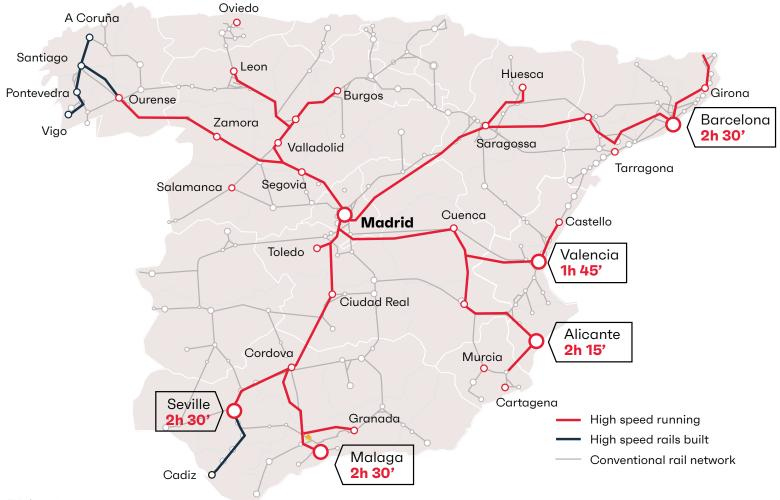
Sources: Ernst & Young, Google Maps



Source: MF&F 2020

#### **Connected to Spain by High Speed Rail**

Madrid is the main hub of Spain's high-speed rail network. At 3,000 kilometres, this network is second longest in the world, beaten only by China's.



Source: Renfe, El País, et al.

Spain's High-Speed Rail system will be unified, expanded and liberalised, with Madrid as its centre

# Madrid Nuevo Norte

02

# The project

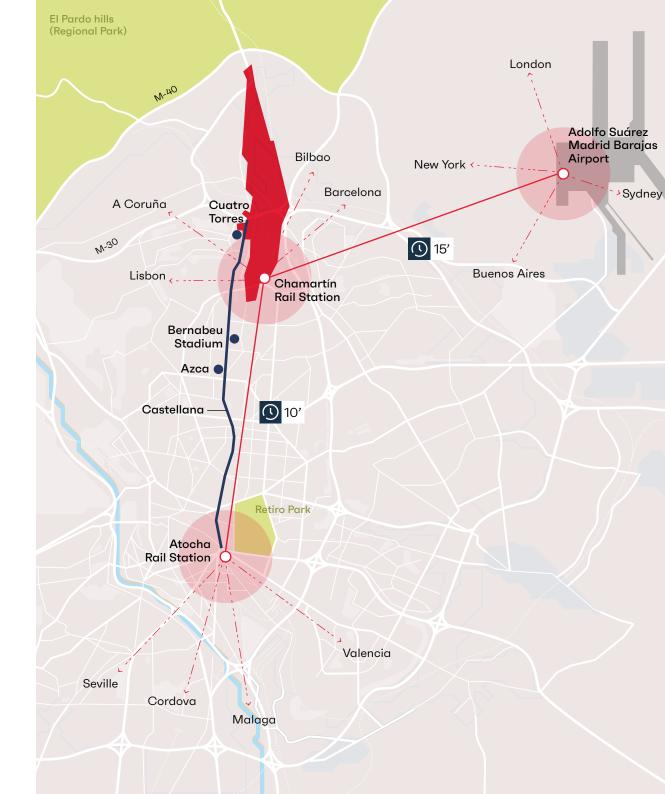
# Context and magnitude

#### **Strategic location**

Madrid Nuevo Norte is strategically located in the northern area of the capital, **in the heart of Madrid's urban and business hub**.

The Madrid-Chamartín-Clara Campoamor Station is located inside the project area, with its immense potential to connect to the rest of Madrid and Spain.

The project is also located just minutes from Adolfo Suárez Madrid-Barajas International Airport. Madrid Nuevo Norte will have maximum accessibility to the rest of the city and the region thanks to a hyper-connected public transport network and direct access to the M-30 and M-40 ring roads and the A-1 motorway.



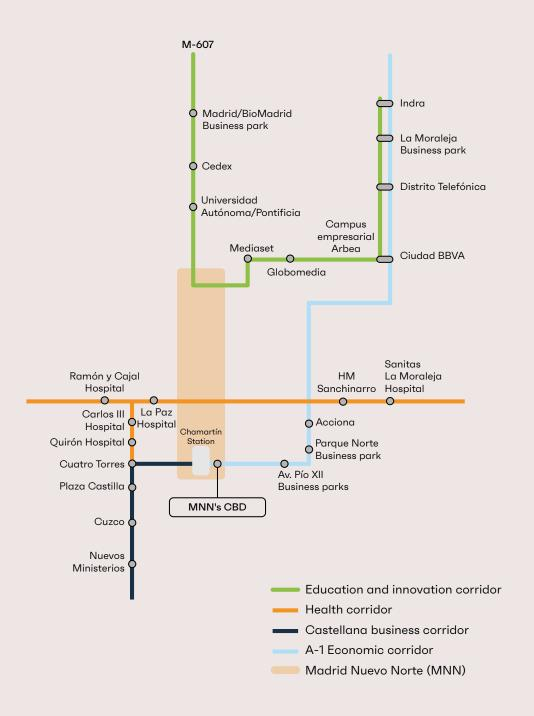
#### Scope

Madrid Nuevo Norte will be developed over an area of approximately **2.36 million square metres**. The project's north-south distance is the same as the distance between Plaza de Castilla and the Neptuno fountain, in the historical city centre.



#### **Axes of activity**

The city's main economic hubs converge in Madrid Nuevo Norte, along with other areas of activity such as healthcare, education and technology.



#### What's happening in the north of Madrid?

A variety of important projects of different sizes are currently underway in the northern part of the capital.

#### 1 CIUDAD DE LA SALUD

Comprehensive reform of the La Paz Hospital and a new campus for healthcare, teaching and research activities. The surface area is doubled, up to 550,000  $\text{m}^2$ , with a public investment of  $\leqslant$  1,000 M.

#### **2 METROPOLITAN FOREST**

A 75 km wooded ring with 100,000 indigenous trees surrounding Madrid. It connects to Madrid Nuevo Norte's network of parks.

#### **3 NORTH JUNCTION**

Second phase of remodelling the strategic junction that will reduce CO<sub>2</sub> emissions by 70%.

#### 4 AZCA

The old CBD is being renovated as part of a private initiative to apply sustainability criteria and create a new contemporary image.

#### **5 SANTIAGO BERNABÉU STADIUM**

With a budget of € 575 M, the stadium will be a new icon of the city. It will have spaces for leisure, restaurants, a museum and will renovate 66,000 m<sup>2</sup> of urban environment.

#### **6 CLESA**

"Oria Innovation Campus": a mixed-use complex with offices, student housing, rental housing, and a research centre.

#### **7 IE TOWER**

A mixed-use tower in the Cuatro Torres business complex, with a business school (IE), a private clinic (Quirón) and 16,000 m<sup>2</sup> of commercial and leisure areas.

#### **8 CENTRO INTEGRAL DEL TRANSPORTE (CIT)**

Madrid Metro headquarters and future Metro museum.



## A strategic project

#### A dense, compact environment for a variety of uses

Madrid Nuevo Norte's urban planning is dense, compact and is designed for a mixture of uses, seeking to promote **urban life**, **economic activity** and **the welfare of citizens** at all scales.





Total figures in thousands of m<sup>2</sup>

Green spaces

Commercial

Public facilities Residential

Other public services

#### APE 05.31 APF 08.20 **Chamartín CBD** Malmea-San Roque-Tres Olivos $m^2$ Area 793,878 Area 1.029.647 **Gross Floor Area** 1,300,000 **Gross Floor Area** 965,321 Free-Market Housing 207,180 Free-Market Housing 564.859 Affordable Housing 52,820 149,479 Affordable Housing Offices 987,000 Offices 214,864 Retail 53,000 Retail 36,119 NÞ APR 05.10 **Chamartín Station** $m^2$ APE 08.21 236,324 Area Las Tablas Oeste **Gross Floor Area** $m^2$ 180,000 Offices 180,000 Area 304,976 **Gross Floor Area** 211,992 Free-Market Housing 58,578 Affordable Housing 15,619 Offices 123,795 14,000

Retail

#### Sectors and buildable Gross Floor Areas

For management purposes, the project is divided into **four** domains. These are governed under the same guidelines of sustainability, innovation and urban regeneration while also respecting the specific physical characteristics and identities of each one at all times.

#### **Key economic impact for Spain**

Madrid Nuevo Norte and the public infrastructure associated with the renovation of the north of the capital will also have an economic impact on the region and on the country as a whole. This effect was analysed in a study by the L. R. Klein Institute for Economic Forecasting, attached to the Universidad Autónoma de Madrid (UAM).

Over the course of the project's 24-year life span, Madrid Nuevo Norte will have a significant impact on the regional and national economies. In Spain it will generate a total of:

**Impact on national GDP** 

€ 15.2 B

**Total capital flows** 

€ **25.2** B

Investment needed to transform the north of Madrid

€ 11.1 B

€ 1.8 B

in public investment

€ 9.3 B

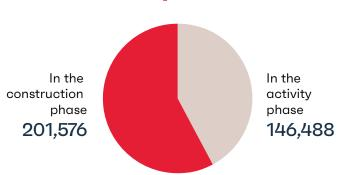
in private investment

Additional private investment to buy real estate

€ 14.1 B

Jobs linked to the project

348,064



## Innovation and sustainability

#### A model of innovation for the EU

The European Commission has selected Madrid Nuevo Norte as a pilot project and a reference in innovation in several projects to increase the efficiency of urban environments and buildings.

## Participation in European institutions that support Madrid Nuevo Norte's uniqueness and innovation:

### > Energy: District heating and cooling networks:

#### THERMOS (H2020)\*.

European Comission Project promoted by the European Commission, which has chosen Madrid Nuevo Norte as a case study.

#### **PROBONO (H2020).**

European Comission Positive-energy district geothermal network project for the Las Tablas Oeste domain.

### > Low-emissions construction:

#### EU CINCO.

Climate KIC (European Comission) Project that analyses how to decarbonise construction, with Madrid Nuevo Norte as a case study.

Laudes Foundation & FIT

#### > Mobility:

#### RAISE-UB.

EIT Urban Mobility KIC (European Comission) Shared mobility vehicles in the areas around railway stations.

### > Standards. Promote decarbonisation:

#### MADRID DEEP DEMO.

climate emergency.

EIT Climate KIC (European Comission) – Ayuntamiento de Madrid Test bench for Madrid's transition to a regulatory model that mitigates the



Funded by the European Union

## Case study and example in EU research

<sup>\*</sup>This project has received funding from the European's Union Horizon 2020 research and innovation programme under grant agreement No 101037075

#### Madrid Nuevo Norte, an international benchmark

Madrid Nuevo Norte aims to serve as a model of sustainability and innovation for urban developments around the world.

In addition, it is the first project be simultaneously pre-certified according to the most prestigious international standards, BREEAM ES URBANISMO 2020 and LEED v4.1 Cities and Communities Plan and Design, to achieve the highest social, economic and environmental standards.

# Ground-breaking urban design, pre-certified by the most prestigious sustainability seals







#### In line with the 2030 Agenda

Madrid Nuevo Norte has a positive impact on the 17 Sustainable Development Goals (SDGs), contributing to the achievement of 51 targets. It is, therefore, a key element in Madrid's first Voluntary Local Review (VLR) for achieving global objectives in the field of urban planning.



#### **The SDGs in Madrid Nuevo Norte**

		1 NO POVERTY <b>市</b>	2 ZERO HUNGER	3 GOOD HEALTH AND WELL-SEEING	4 QUALTY EDUCATION	5 GENDER EQUALITY	6 CLEAN WATER AND SANIGIBOR	7 AFFORDABLE AND CLEAN EMERGY	8 DECENT WORK AND ECONOMIC SROWTH	9 NEOSTRY, IMPOUNDER  INDIFFRATIONUE	10 REDUCED PEQUALITIES	11 SUSTABABLE CITES AND CHARACTERS	12 RESPONSIBILE CONSUMPTION AND PRODUCTION	13 CHWATE ACTION	14 IFE BELOW WATER	15 OF LAND	16 PEAGE JUSTICE AND STRONG INSTITUTIONS	17 PARTNEESSIPS
Urban Design	樺	•	•	•	•	•		•	•	•		•		•	•	•	•	
Energy	<del> </del>		•				•	•		•	•	•	•	•			•	•
Drainage							•								•	•	•	•
Circular Economy													•	•				•
Accessibility	~°	•		•		•			•			•						•
Digitalisation	$\bigcirc)$						•	•		•	•	•						•
Logistics			•	•														•
Mobility	0=0			•				•	•	•	•	•		•		•		•

## An ambitious, comprehensive sustainability strategy

A comprehensive strategy has been developed that defines guidelines for urban development projects, with sustainability and liveability as the key aspects in new developments.

This strategy is defined in eight white papers and contains technical analyses, best practices, as well as the requirements, guidelines and implementation strategies.

It also proposes lines of research, pilot tests, roadmaps and the requirements to apply the measures.

# Providing solutions to major urban challenges



#### **Urban Design**

Green infrastructure



#### **Energy: Decarbonisation**

Carbon Neutral



#### Drainage: Water use

Minimising the water footprint



#### **Circular Economy**

Minimise the materials footprint



#### Accessibility

Urban planning for everyone



#### Digitalisation

Moving towards smart cities



#### **Last Mile Logistics**

Sustainable and innovative



#### **Sustainable Mobility**

Design centred around public transport

#### **Construction phase**

#### **Demolition waste management:**

- > Reduction of +9,000 tonnes of  $CO_2$
- > Reduction of carbon footprint ±70%
- > Reuse of 92% of waste on site + additional 6% in specialised plants

#### **Building construction:**

- > Study of life cycle and polluting materials in construction projects
- > Decarbonisation through the design
- > Substitution of gardens for paved surfaces: reduces carbon footprint in construction

#### **Mobility**

## Change in the mobility paradigm:

- > 80% of trips by sustainable means
- > 13 km cycling network connected to existing infrastructure
- > Walkable city

#### Intermodality:

> Hubs and nodes

## Public transportation structures urban design:

Increased buildable GFA and mix of uses around transportation hubs

## Hyperconnected public transport network:

#### **Deterrent measures:**

- > Fewer parking spaces
- > Public transport given priority

#### Decarbonise private transport

- > Deploy electric vehicle infrastructure
- > Shared mobility



#### **Resources & Nature-Based Solutions**

#### Sustainable Urban Drainage Systems:

- > Respecting the water cycle
- > 70% reduction of water discharged to sewer systems
- > Reduction of energy demand management of drainage networks

#### Reclaimed water:

- > Reduction of drinking water demand: ±48%
- > Domestic network for sewage discharge (under study)

### District heating and cooling networks

> Energy savings in offices and homes

## Non-renewable consumption: 50% less than the maximum allowed by law

## Green infrastructure as a CO<sub>2</sub> sink:

- > Green corridor
- Connection with regional ecosystems
- > Naturalisation of façades and rooftops

#### A ground-breaking process for citizen engagement

For the first time in its geographical environment, a project of these characteristics is committed to **informing, consulting and involving citizens** at all stages, with the conviction that the only way to build a city is by placing people at the centre and ensuring social support that guarantees the development's success.

This support is shown by the extent of citizen participation over time and **the historical consensus on the project** by all the public institutions involved in its development, with all of the political groups represented in the Madrid City Council voting in favour of it.

The project involves citizens and groups from the adjacent neighbourhoods, as well as from the entire city of Madrid, taking into account **the diversity of age, gender and abilities**, in order to take their needs into account and incorporate them into the project.

45,306

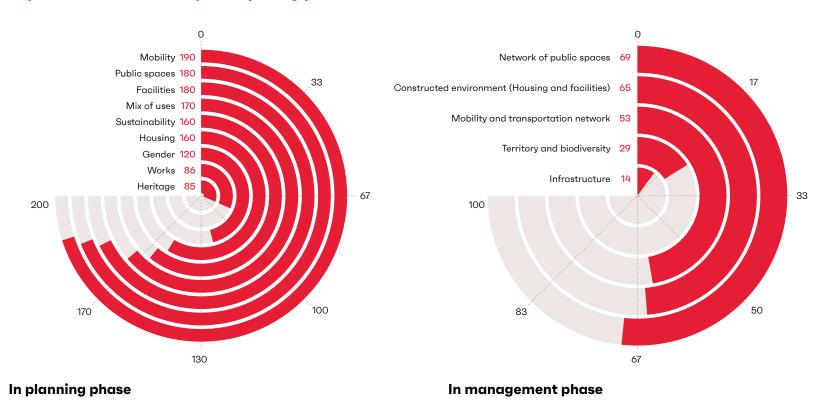
direct participants

The quality of citizen participation in Madrid Nuevo Norte is evaluated continuously based on the assessment criteria of two international organizations:

- > International Association for Public Participation (IAP2)
- National Standards for Community Engagement -Scottish Government

The process also meets BREEAM pre-certification standards


#### Topics addressed in the participatory process



Source: Madrid Nuevo Norte Citizen Participation Process Assessment Report.

Almudena Cano PhD, London Doctoral Design Centre

## Madrid Nuevo Norte is centred around people



## **Real Estate**

## Housing



#### **Housing market opportunities**

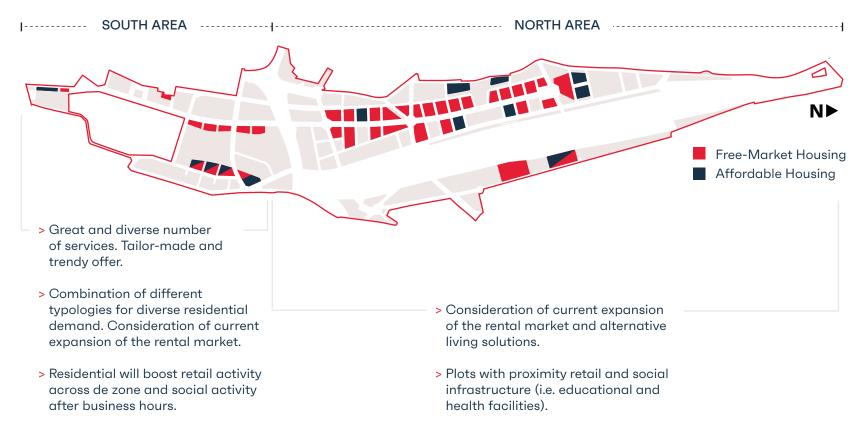
#### Market context and trends

- > Singles and couples are projected to be the largest growing groups among households in 2035.
- > Homeownership perception has been changing and younger generations do not prioritize purchase over renting.


# Second-to-none location for living in Madrid

#### The proposal of Madrid Nuevo Norte

Full urban accessibility (15 min city)



## **Offices**



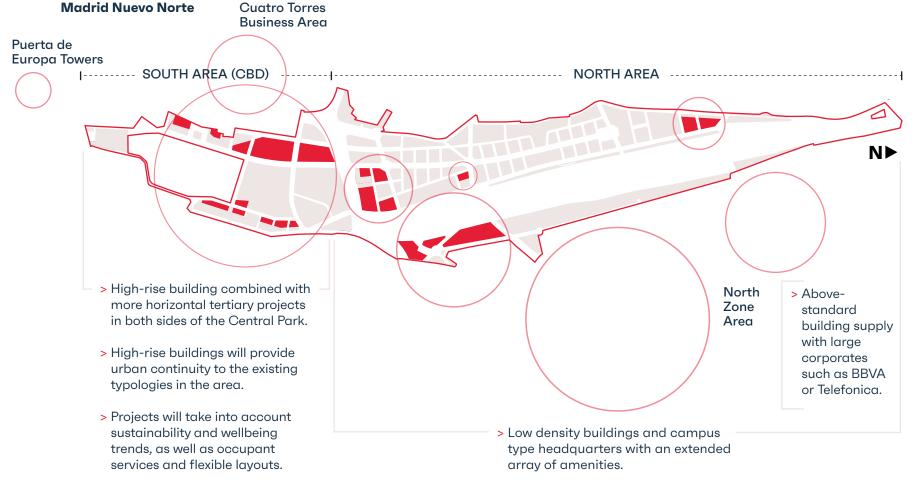
#### Office market opportunities

#### Market context and trends

The proposal of

> Current Madrid's CBD area has an outdated stock. Scarcity of new developments. More than half of the stock in the CBD is below Grade A.

## A magnet site that will impulse a thriving project



## Retail



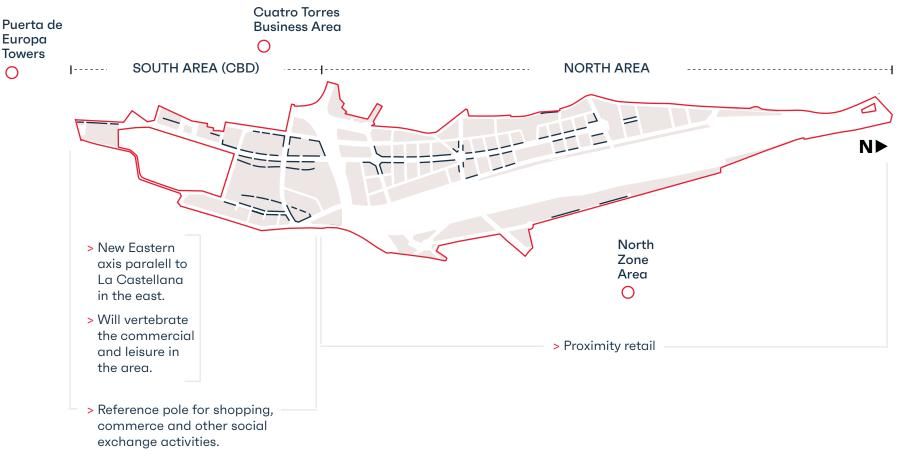
#### **Retail market opportunities**

#### Market context and trends

> International trends are moving increasingly towards streetlevel retail and shopping in urban environments that make pedestrians a priority.

## Locating your business in the new icon of Madrid

#### The proposal of Madrid Nuevo Norte

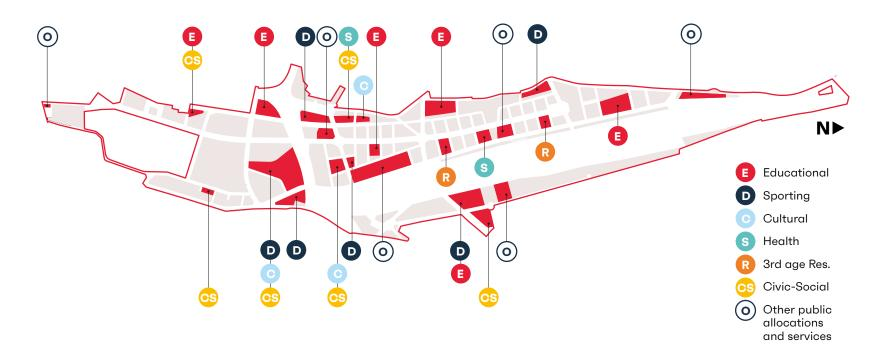


## Landmark facilities

#### **Public facilities in Madrid Nuevo Norte**

The generous volume of space dedicated to social infrastructure will leverage residents for educational services, health facilities or spaces for cultural venues.

But far beyond a response for local needs, the project foresees the use os reserved public land as a reference site to complement existing educational, health clusters or a cultural magnet that will position the uniqueness of the place. Madrid Nuevo Norte has identified 4 singular land plots to generate a magnet site to boost the project. Proposals currently under analysis are oriented to life sciences sector, the expansion of Madrid existing cultural proposal, higher education and start-up incubators.





#### **CREA MADRID NUEVO NORTE**

Follow us on:











www.creamadridnuevonorte.com